2011 PRESERVATION PA: PENNSYLVANIA "AT RISK" NOMINATION

[NOTE: This form is intended for more common historic resources ("sites") such as buildings, structures, or sites; not objects. By their very nature "Keystone Markers" as a group constitute an atypical "site," but language chosen for this application tries to keep as closely as possible to the questions asked in the nomination form].

1. PHYSICAL DESCRIPTION

Keystone Markers are decorative, cast iron signs, measuring approximately 21" x 38", with integral cast lettering and a matching raised outer edge [FIGS. 1&2]. Markers were originally painted in the rich blue and gold colors so often associated with the Commonwealth. The name is derived from their distinctive silhouette, which includes a Pennsylvania "keystone" overlaid onto a rectangular field with rounded corners. Each sign bears raised cast lettering on the face that typically provides relevant information on the specific town in which the Marker is located: (1) Name of town; (2) Distance to next town; (3) Derivation of town name; and (4) Date the town was founded. The Marker signs were matched with ornate, fluted cast iron posts of complimentary design [FIG. 2]. These "town name" Markers were originally installed along state highways at each entrance to a city, town or village, typically numbering from two (2) to five (5) or more at each location, they served as a welcome greeting to residents and travelers alike.

A second type of Keystone Marker, similar in design to the "town name" sign, was used to mark the rivers, creeks and streams across Pennsylvania. These Markers were placed on or approaching bridges over the waterways so named. Unlike the single-sided signs described above, the "stream" Markers were typically double-sided, with the name (only) appearing on both faces. Thus they could be read by travelers in either direction and only one marker per bridge crossing was required. These "stream" signs were also paired with complimentary, decorative cast iron posts [**FIG. 3**].

2. HISTORICAL SIGNIFICANCE

The Keystone Marker program was conceived by the former *Pennsylvania Department of Highways (PA DOH)* in the early 1920's, as the widespread popularity of the automobile swept the nation and the influence of the Good Roads Movement reached its peak. As the primary road sign "type" of the *PA DOH*, literally thousands were installed throughout the Commonwealth over the course of the next several decades. In fact, the Markers became part of the next chapter in the history of progressive road building that began in Pennsylvania during the first half of the 18th Century, prior to the American Revolution.

The earliest documented reference to the Keystone Marker program found to date appears in the Department's Biennial



FIGURE 1: RESTORED FRONT-MOUNT, CAST IRON "TOWN NAME" KEYSTONE MARKER, MOUNTED ON ORIGINAL POST.

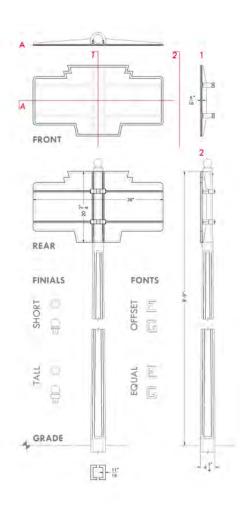


FIGURE 2: DRAWING OF A TYP. FRONT-MOUNT, CAST IRON KEYSTONE MARKER, INCLUDING SIGN, POST AND BALL

2011 PRESERVATION PA: PENNSYLVANIA "AT RISK" NOMINATION

Report for 1926-1928. It simply states that: "The Department also makes a practice of marking the limits of boroughs with cast iron signs on which are a few facts as to the date the community was founded and the derivation of its name." The Report goes on to say that: "During the biennium 1,359 information signs were placed, including historical [i.e., "town name"], stream, summit, state institution, speed limit and parking restriction signs." [**FIG. 3**]. The Report also includes a photograph of a typical "town name" Marker, located in the Warren County town of Tidioute [**FIG. 4**]. This is the earliest photograph of record, though the exact date is unknown, and the Marker does not appear to be brand new.

Archival research as well as physical evidence gathered from surviving original Keystone Markers confirms that at least two foundries in the state produced the castings to PA DOH specifications, including Carlisle Foundry Company of Carlisle and Geiser Manufacturing Company, of Waynesboro [FIG. 5].

3. STATUS / RECOGNITION

Keystone Markers are distinctive symbols of Pennsylvania, and serve to reinforce both a traveler's sense of arrival and a citizen's sense of community and shared pride of place. While once ubiquitous in number, they have always been unique to each place they described and still serve to promote the cultural heritage of places large and small across the state [**FIG. 6**].

As noted previously, the Markers were installed by the Pennsylvania Department of Highways, predecessor agency to today's Department of Transportation (PennDOT). As such, all were placed within the "right-of-way" corridors along the state highways on which they were located, and thus for all practical purposes on public property. Many have been lost or even relocated for numerous reasons: (1) Portions of original State highways along which countless Markers were located have been bypassed or rerouted, so these Markers are now on township or borough roads and city streets; removed from clear PennDOT jurisdiction; (2) Road Widening projects have resulted in the disappearance and loss of Markers removed during construction, and even those fortunate enough to be salvaged and reinstalled are often relocated to parks or town commons far from their original locations and apart from their intended purpose; and (3) Development and Urban Sprawl has removed the context and countless Markers, as the rural landscape along state highways was altered and development densities increased dramatically.

4. THREAT

As noted above, thousands of Keystone Markers were installed by the PA DOH during the first half of the 20th Century as town

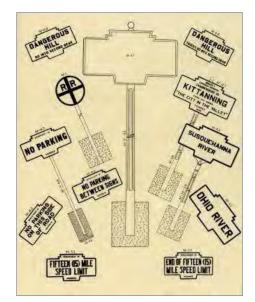


FIGURE 3: ORIGINAL PA DEPARTMENT OF HIGHWAYS KEYSTONE MARKER "TYPES".



FIGURE 4: ORIGINAL PA DEPARTMENT OF HIGHWAYS KEYSTONE MARKER PHOTO.




FIGURE 5: ADVERTISEMENT FOR GEISER MFG. CO., ONE OF TWO ORIGINAL, DOCUMENTED MARKER FOUNDRIES.

2011 PRESERVATION PA: PENNSYLVANIA "AT RISK" NOMINATION

name, stream, speed limit and danger signs, among others [FIGS. 3&7]. Initially at least two, if not more, of these Markers were installed in most towns along state highways. It is quite uncommon now, some 85 years after their introduction, for a town to have more than one or for a stream to be marked by any at all.

Officially the Keystone Markers belong to the PA Department of Transportation (PennDOT), having inherited them from the PA DOH, but the current state agency has countless other priorities and limited resources, so as a result the Markers are, for all practical purposes, neglected and orphaned. Much to their credit, PennDOT policy "encourages their Engineering Districts to enter into agreements with local civic groups to maintain these markers." However, this policy is rarely promoted and PennDOT's administration is not proactive in such encouragement. In fact, no single example of such a partnership agreement could be provided by the Department upon request. These orphaned Markers and neglected stewardship responsibilities have lead directly to losses: (1) There is not clear process for recovering stolen Markers; (2) Lack of a regular maintenance program makes the Markers easy prey for scrap metal thieves; (3) Many municipalities are unclear regarding the status and ownership of the Markers and are either reluctant to do anything with them, or take unilateral action in their regard; and (4) Even private citizens have taken ownership of Markers, for better or worse.

Many Keystone Markers have already been lost for reasons previously stated, and nearly all of those that remain in situ are potentially vulnerable to the same pressures and may well be lost at any time. Deferred maintenance is one of the most serious threats, as the forces of weather and time cause the steady deterioration of all Markers [FIG. 8] and those damaged by accident or intent usually go unrepaired [FIG. 9]. Even those that are fortunate enough to receive attention from well-meaning persons often bear the marks of obvious and unsympathetic repairs and interventions [FIG 10].

The original decorative cast iron posts of many Markers have lost or discarded, and as a result, many Marker signs have been remounted. In most cases, they have been paired with modern round pipe, square tube, or wooden replacement "break away" posts [FIGS. 10&11], as there are no historically accurate "safety" alternatives. Even more unfortunate, are Markers that now have no post at all [FIG. 12]. Nearly all have a slight or "healthy" cant or lean and require proper resetting.

In limited instances only an empty post remains on the roadside, to mark the original location of a lost Keystone Marker. And on occasion "missing" Markers are found tucked away in the back corner of a maintenance shed, barn, garage, basement or attic.



FIGURE 6: A TYPICAL "TOWN NAME" MARKER GREETING TRAVELERS.



FIGURE 7: ORIGINAL PHOTO OF FRONT-MOUNT "DANGER" SIGN AND POST.



FIGURE 8: DEFERRED MAINTENANCE LEAVES WEATHERED MARKERS VULNER-ABLE TO THEFT AND FURTHER DAMAGE.



FIGURE 9: DAMAGED MARKERS OFTEN GO UNREPAIRED, ENCOURAGING THEFT.

2011 PRESERVATION PA: PENNSYLVANIA "AT RISK" NOMINATION

5. PRESERVATION ISSUES

The Keystone Markers are part of a rich treasure trove of under-valued resources associated with American highways. As nearly century-old guardians to the gateways of our communities, the Markers are Commonwealth icons and their presence or loss speaks directly to the strength of our identity as Pennsylvanians; an identity-building central to the purposes of preservation. Finally, the issues affecting the Keystone Markers are emblematic of those affecting historic highway resources across the Commonwealth and the nation.

A. THE PUSH TO PRESERVE THE KEYSTONE MARKERS IS PART OF A GROWING NEED TO RECOGNIZE HISTORIC HIGHWAY RESOURCES AS UNIQUE AND WORTHY OF PRESERVATION.

Preservationists across the country are beginning to appreciate the importance of highway-related resources to the American story. Among them is Daniel Marriott, who writes:

We are a nation of drivers. Our culture, our economy and our architecture have long been defined by the road. We refer to the "Great White Way" (New York's Broadway), we get our "Kicks on Route 66," we refer to living "in the fast lane" even when we are not in an automobile and our politicians in Washington, DC don't understand us with their "inside the beltway" mentality. Our entrepreneurs have developed the "drive-in," the "drive-thru," and the "drive-up". Our architects, planners and landscape architects have responded with rational plans to accommodate the automobile in places like Radburn, New Jersey, Greenbelt, Maryland and Irvine, California. Our promoters have responded with a glittering Strip in Las Vegas and the ubiquitous strip in the suburbs.

John Steinbeck immortalized Route 66 in the Grapes of Wrath with his vivid descriptions of the dirty and desperate faces of the "Okies" fleeing the oppression of environmental degradation and financial injustice during the dust bowl; and later he took us on a romantic driving journey across the nation in Travels With Charley. William Least Heat-Moon gave us Blue Highways and MGM gave us a yellow-brick road.

Many of the most significant events of the twentieth century were celebrated with ticker-tape parades on Broadway, while one of the most powerful events of that century took place along a dusty highway as an oppressed people marched from Selma to Montgomery to demand the right to vote. We can credit the Interstate Highway System for launching a post-war boom and immediately deride the system for dividing many urban communities.



FIGURE 10: UNSYPATHETIC REAPIRS HAVE AN IMPACT ON HISTORIC INTEGRITY.



FIGURE 11: AVAILABLE MODERN "BREAK AWAY" MOUNTS ARE UNSYMPATHETIC.



FIGURE 12: LOSS OF CONTEXT/PURPOSE HAS AN IMPACT ON HISTORIC INTEGRITY.

2011 PRESERVATION PA: PENNSYLVANIA "AT RISK" NOMINATION

For many of us, the road is associated with more personal memories. A trip to grandma's along a winding road during a gentle snow, the new and unfamiliar landscapes rolling by the backseat window on your first big family vacation, a favorite drive where you, the automobile and the road become one.

Yet for such a powerful imprint to be placed on the landscape, very little has been said about the need for the preservation of our highways and byways. It has only been in the last few years that serious efforts and legitimate dialogue have begun to address the preservation of this uniquely American resource—the historic road.

... The benefits of preserving and managing a historic road are significant and diverse. They may include opportunities for heritage tourism and economic development, improved safety and efficiency, restoration of historic structures and features, and simply the civic pride associated with a better and more comprehensive understanding of a community's transportation heritage....

--Paul Daniel Marriott, author Saving Historic Roads

B. KEYSTONE MARKERS ARE CENTRAL TO THE IDENTITY BUILDING THAT IS THE AIM OF PRESERVATION ACTIVITIES IN THE COMMONWEALTH OF PENNSYLVANIA.

(1) The Keystone Markers are the most uniquely "Pennsylvania" of the Commonwealth's endangered highway resources and were part of a national Good Roads movement led by Pennsylvania.

The Keystone Markers are perhaps the most "Pennsylvania" of all of the state's historic roadside resources. In shape, color, location, text, design, construction, and material, the Keystone Markers speak what it means to be from Pennsylvania.¹ More importantly within the context of historic highways, the Markers are a direct link to a period when Pennsylvania led the nation in highway building and highway technology. Created by *PennDOT's* predecessor, the *Pennsylvania Department* of *Highways* (*PA DOH*), just after the First World War, the Markers were products of the height of the "Good Roads" Movement sweeping the nation at the time. Founded in 1903, the *PA DOH* was one of the earliest of such departments of any state in the nation and its road-side markers were literally signs of Pennsylvania pride.

One of the earliest turnpikes in the nation, stretching between Philadelphia and Lancaster, was begun in 1793, and proved the financial advantages of a well-planned highway. The first federally-funded interstate highway, the National Road, was constructed through the Commonwealth in 1811. In 1913, the Lincoln Highway Association was formed to build one of the first ¹ Shape: The marker's distinctive shape reflects our once-revered status as the of keystone the American states. Pennsylvania once led the growing nation in all aspects of technological and social to progressivism which American ascendancy may well be ascribed. Road building was no exception, and Pennsylvania was a pioneer in both road construction and the promotion of highways as courses of tourism as well as commerce.

Color: The signs are painted in our state's official colors, Pennsylvania Blue and Gold/Yellow. We have special paint formulas to match the official state colors.

Location: The markers were placed at each of the principle entrances to our towns and cities. They also marked other places of interest, including rivers, creeks, trails, etc. The markers always served as much to spark interest in the Pennsylvania places they represented as much as they were useful for wayfinding. Many towns had multiple markers along each of their principle thoroughfares.

Text: Certainly the markers celebrate the storied town names of Pennsylvania. The markers indicate not just where you are but also the name of the next town and the distance to it. They also included a bit about how the town got its name. They were oriented, then, not just for helping travelers find their way but also toward sparking interest in the place they denoted. See also "what the markers denote".

Design: Markers consist of a sign and pole. Close inspection of the markers reveals the level of sophistication in design that was common to the ferrous industries upon which Pennsylvania was built. The historic poles dovetail perfectly with the signs. That so many markers have stood for over 60 years with no maintenance is a testament to the quality of their design.

Construction: The markers were constructed right here in Pennsylvania. Our replicas and replacement parts will be as well.

Material: Constructed of cast iron, the keystone signs and their specially-designed ornate posts were products of Pennsylvania's proud iron industry and worked together to make a strongly positive memorable and statement of place. Pennsylvania was the earliest iron maker in the colonies and its iron and steel literally built the nation. Everything from locomotives to the Golden Gate Bridge and Panama Canal lock gates were built in Pennsylvania.

2011 PRESERVATION PA: PENNSYLVANIA "AT RISK" NOMINATION

modern transcontinental roads, and its route would cross the length of Pennsylvania. Finally, the Pennsylvania Turnpike, opened October 1, 1940, and represented the very future of modern travel and as such, set design precedents that were copied around the world for decades.

The Keystone Markers are tangible reminders of this great heritage and serve as inspiration for the future.

(2) The loss of Keystone Markers exemplifies the degradation of our community gateways that results in a loss of community identity.

The Keystone Markers not only denote the entrances to many Pennsylvania places, they are themselves the gateway to those places. They are the first impression visitors have of that Pennsylvania place and, as we all know, a good first impression is invaluable [**FIGS. 4,6&13**].

As distinguished planner, scholar, and Senior Resident Fellow at the Urban Land Institute, Edward McMahon has said, "The gateway into a community is like its 'front door.' It provides the introduction to a community. It can either express a community's pride and sense of place or it can give a community a poor public image."

Truly, the Keystone Markers make a positive first impression, but consider it for yourself. (The following sections are taken from Mr. McMahon's work in <u>Better Models for Development in Pennsylvania</u>, completed for the Pennsylvania Department of Conservation of Natural Resources.)

Compare the photos of the community gateways [FIGS. 13&14]. Then ask yourself the following questions:

- Which gateway makes a better first impression?
- Which one looks like a community with a sense of pride?
- Which community looks like one in which you would rather spend time and money?
- Which one looks more like the gateway into your own community?

Many parts of a town or community have boundaries drawn around them. These boundaries usually exist in people's minds. They mark the end of one kind of activity or one kind of place and the beginning of another. In many cases, a community can be made more memorable, more vivid, and more alive if the boundary that exists in people's minds also exists physically on the ground. In rural areas, gateways provide an area of transition between town and countryside; in urban areas they



FIGURE 13: A TYPICAL "GATEWAY" KEYSTONE MARKER GREETING TRAVELERS AND SHOWING A SENSE OF PRIDE.



FIGURE 14: MODERN "GATEWAY" SIGNS ARE OFTEN AFTERTHOUGHTS. THEY ARE STANDARDIZED, REFLECTIVE HIGHWAY SIGNS DEVOID OF CHARACTER.

2011 PRESERVATION PA: PENNSYLVANIA "AT RISK" NOMINATION

help mark the boundaries between one community or neighborhood and another.

A community's image is fundamentally important to its economic well being. Gateways can provide information to tourists by directing them to areas of interest and by providing clues to the historical, cultural, and economic foundation of an area. How we plan and build along highway corridors is critically important to the character of Pennsylvania communities and the image and economic health of our state.

The Keystone Markers are essential in defining a sense of place individually for each community, but also in establishing an identity of individual communities as an important part of the greater collective that is Pennsylvania. Further, we see the Markers as powerful reminders to Pennsylvanians about their own role as citizens of their community, of Pennsylvania, and the nation.

Each time a traveler crosses the threshold into a Pennsylvania town, the very visible image of the Keystone Marker reminds them that not only the town itself but also they, in their everyday role in it, be it as parents, taxpayers, educators, civil servants, volunteers, etc., hold a keystone place in the great arch of American life. As powerful if subtle affirmations of the place Pennsylvanians have, do, and can hold in the world, the Markers remind us of our responsibilities as custodians for the future rather than mere consumers in the present.

C. THE PRIMARY THREATS TO THE KEYSTONE MARKERS ARE THE SAME FACED BY HISTORIC HIGHWAY RESOURCES ACROSS THE COMMONWEALTH AND THE NATION.

Among the threats to the Keystone Markers are: (1) The condition of the Markers; (2) Bureaucratic hurdles increasing the difficulty of their preservation, (i.e., PennDOT, NPS/PHMC, NRHP eligibility; and (3) Ignorance and poor communication regarding their plight and importance.

The effort to save the Keystone Markers is part of the "serious effort and legitimate dialogue" Daniel Marriot spoke of. However, even with the Keystone Marker Trust's efforts and those of others across Pennsylvania and the United States, historic highway resources are being lost through demolition, neglect and poor management. Generally, this is due to poor policy on the part of highway agencies and/or municipalities combined with, simply stated, ignorance and poor communication.

2011 PRESERVATION PA: PENNSYLVANIA "AT RISK" NOMINATION

(1) Condition of the Markers: Over the course of the 60 years since the last Keystone Marker was installed, *PennDOT* has deferred all maintenance for them, though they continue to retain ownership. Today, thousands of Markers are missing and most of those remaining are damaged. Many are rusted, leaning, missing pieces of the sign, missing finials, and crowded out by poorly located modern signage. Losses of the Keystone Markers are slow and incremental. It is has only been through the *KMT* website and outreach that we have found people actually do notice the Markers and miss them when they are gone.

(2) Bureaucratic hurdles increasing the difficulty of Keystone Marker restoration,

PennDOT, like many state transportation agencies, is charged with the safety and efficient movement of the traveling public, and does not necessarily prioritize the historic preservation during their planning process. Consequently, PennDOT lacks clear policy regarding Marker care and maintenance. Some of the issues this lack of policy creates include:

- **a.** PennDOT will not relinquish ownership of the Markers but also will not expend any of its own resources to preserve them, even when the Agency itself is the cause of damage or loss.
- b. PennDOT's Traffic Engineering Manual (Publication 46), March 2008 Edition, 2.10.3 "Historical Markers" encourages its eleven Engineering Districts across the state to enter into agreements with local civic groups to adopt Keystone Markers. In the case where the Agency removes a Marker, this same regulation directs the Districts to stockpile the signs and posts for future use. However, there is no regulation in place to enforce either of these directives and there is no follow-though mechanism.
- c. PennDOT has not provided any guidance to its Districts regarding the placing of modern signage, which often clutters, crowds or even duplicates the existing Markers, even when there are better alternatives.
- **d.** PHMC and the National Park Service have failed to interpret the National Register Criteria to include collections of historic road-side objects such as the Keystone Markers.
- e. Thus, PennDOT has not included the Markers in its scoping documents when reviewing impact to historic resources because it has not yet recognized the Markers as "historic". As a result, Markers are removed or destroyed as part of PennDOT projects.
- f. Though the Keystone Marker Trust is working to make available historically-accurate posts that meet "breakaway" standards, many municipalities interpret PennDOT regulations to mandate that historic posts must be discarded in favor of Agency approved "safe" options.

2011 PRESERVATION PA: PENNSYLVANIA "AT RISK" NOMINATION

(3) Ignorance and poor communication

Although well-intentioned, the general quality of Marker restoration, adoption, and maintenance, typically exhibits a lack of understanding for accepted preservation standards and technical knowledge. Many municipalities, civic groups and individuals with the interest and ability to do ge involved in the preservation of the Markers not know they can adopt them. *PennDOT* places the onus on its Engineering Districts to find adopting parties, which is particularly problematic when many in the Districts do not themselves know of the policy of allowing for such adoptions.

While the *Trust* has and continues to work to develop maintenance guidelines and historically-accurate replacement parts, a lack of knowledge on the part of would-be "Good Samaritans" has resulted in some unsympathetic and insensitive "restoration" and replacement work. As noted previously, Markers have been removed from their original locations. Some have been re-erected in places that make the "distance to the next marker" information most markers bear non-sensical. Others remain in basements, barns, backyards, etc., and *PennDOT* has been sluggish to exercise their exclusive standing to see Markers returned.

Keystone Marker Trust now has the capacity to produce new, historically-accurate Marker signs and posts for affordable prices (for front-mount "town" name Markers; we are still trying to raise funds to make top-mount signs and poles and the keystone variant sign available). However, other manufacturers offer new interpretations of the original form, which are decidedly lacking in the character defining details of Markers they imitate. The integrity of any design for new Keystone Markers is just as important as the proper restoration of the originals.

6. ELIMINATING THE THREAT

Increased recognition and visibility of the Keystone Marker Program and the plight of the existing Markers is of prime importance to the Keystone Marker Trust. The work the Trust has already done via its website, presentations at conferences, and outreach through electronic and printed media has improved recognition of the Markers exponentially and established them as a legitimate road-side historic resource worth saving. The net effect has been to encourage PennDOT to look differently at the Markers and to encourage dozens of towns across the state to seek KMT help in restoring their Markers.

2011 PRESERVATION PA: PENNSYLVANIA "AT RISK" NOMINATION

Equally important is encouraging *PennDOT* to partner with the Trust to create an "Adopt-a-Marker" program similar to the Agency's own Adopt-a-Highway program. *KMT* has attempted to negotiate a stewardship role with PennDOT in the past, but to date, *PennDOT* has only been willing to accept *KMT* in a role that amounts to that of an unpaid subcontractor not that of a "facilitator" as was hoped.

Encouraging PennDOT to work with the Trust to prosecute Marker thieves and to place "Marker Care Guidelines" and protocols in their standard regulations and specifications would be helpful. Such protocols should call for PennDOT restoring Markers it itself damages and contacting KMT to assist with Marker adoption. Facilitating the ability for Keystone Markers to be used as mitigation efforts for projects affecting historic resources would be helpful. A fund to assist municipalities and civic groups to re-install and restore their Markers would be of benefit, particularly if such funding was tied to preservation-oriented principles embodied in the Keystone Marker Trust Principles (based on the Keystone Principles promulgated by DCNR).

While publicizing the threat through *PresPA's* 2011 "At Risk" List is the first step to raising the awareness of this issue important preservation issue to the next level, it is only a start in the larger efforts to eliminate the threat—efforts that will be carried on by the *Trust* and other like-minded parties and stake-holders in the years to come. However, that first step will serve to broaden awareness of the plight of the Markers and bring possible pressure to bear upon *PennDOT*, *PHMC* and *NPS* at a local, state and even regional level, which *KMT* has been unable to accomplish successfully in the past.

7. SUPPORT FOR PRESERVATION

The Keystone Marker Trust was chartered in 2010 under the Pennsylvania Non Profit Corporation Law and a designated 501(c)3 organization, for the express purpose of rallying and organizing those who support the preservation of the Keystone Markers and is the only entity established in the Commonwealth for this purpose. KMT's Board of Directors and their state-wide network of volunteers remain the staunchest supporters of these important cultural resources:

- a. Keystone Marker Trust (KMT), Contact: Nathaniel Guest, Esq., President/Founder, KMT......(610) 724-9611

- d. Erich Armpriester, VP, KMT......(717) 725-5591

2011 PRESERVATION PA: PENNSYLVANIA "AT RISK" NOMINATION

e.	James Carn, VP, KMT	(570) 419-2793
f.	Jack Graham, VP, KMT	(717) 582-2235
g.	Greg Prichard, VP, KMT	(610) 304-7005
ĥ.	Michael Natale, VP, KMT	(724) 493-9595

8. OPPOSITION TO PRESERVATION

While PennDOT does not actively oppose the Keystone Markers in principle, they do not qualify as committed stewards to what are in fact important cultural resources in the Commonwealth. This is particularly ironic given that their predecessor agency, the PA Department of Highways, initiated the Marker program and current Department of Transportation retains ownership and control of the Markers. It is no surprise that PennDOT lacks any official protocol directing their Districts and field personnel in the properly maintenance, repair, restoration or even disposal of existing Markers. There is no official procedure in place to retrieve Markers that are stolen or "acquired" by individuals. While the Trust has found allies within the Agency at the District level, there continues to be no meaningful response from the highest levels of administration. PennDOT leadership needs to "step up" to the plate and work with the Keystone Marker Trust to enact meaningful reforms that will aid in the preservation of the existing Markers and allow for the installation of new historically accurate Keystone Markers. A partnership between PennDOT and the Trust on favorable terms could see the proper protection and preservation of hundreds of existing Markers and begin to slow the loss of these important road-side objects.

a. Pennsylvania Department of Transportation (PennDOT),

Contact: Central Offices (717) 787-2838

9. FUTURE PLANS

The long-term plans of the Keystone Marker Trust include the restoration, repair and maintenance of the remaining original Markers, (i.e., "town", "stream" and lesser known variants), as well as seeing many of those that are missing re-erected. The Trust's new partnership with Spring City Electrical Manufacturing Co., in Spring City, PA, will see the creation of new casting patterns for the front-mount "town" name sign and post, which will make possible the first new historically accurate Keystone Markers in over half a century. The Trust also hopes to forge lasting partnerships with state agencies, municipalities, civic groups and others interested in continuing the legacy of the Keystone Marker program and erect new Markers across the Commonwealth. Relationships with DCNR and Rail-Trail Associations would re-establish the Markers at trail heads and stream crossings.

2011 PRESERVATION PA: PENNSYLVANIA "AT RISK" NOMINATION

10. HELP FROM "AT RISK" LISTING

Inclusion of the existing Keystone Markers on Preservation PA's 2011 "At Risk" List would serve several purposes, including: (1) Broadening recognition and appreciation for the original Keystone Marker Program and its place in the early history of road and highway growth and development in our State and across the Nation; (3) Promoting the legitimacy of the Markers as historic road-side objects worthy of protection as valued cultural resources; (2) Increasing the public awareness that there is a real need for the proper preservation and maintenance of existing Markers, in order to prevent their continued loss; (4) Encouraging PennDOT and other state agencies to partner with KMT to meaningfully advance the restoration, repair and documentation of existing Markers; (5) Advancing the idea of a PennDOT sponsored Adopt-a-Marker program to help preserve the Markers and increase corporate and private partnership opportunities; (6) Announcing the Trust's new ability to provide replacement parts and even new historically accurate Keystone Marker signs and posts to those who are interested in preserving existing Markers and furthering the success of the new Marker program; and (7) Enhancing the ability of the Trust to continue its efforts to document and catalog the remaining original Markers through a growing state-wide network of volunteers.

11. PREVIOUS PPA INVOLVEMENT

In the past, *Preservation PA* has posted information on the "News & Events" section of their website related to the preservation efforts of the *Keystone Marker Trust*. *PresPA* has also provided letters of support to the Trust for *DCED* and Transportation Enhancement grant applications.

12. OTHER HELP FROM PRESPA

Preservation PA has a state-wide "voice" and "reach" that the Keystone Marker Trust lacks. Original Markers exist in every county of the Commonwealth, so the continuing loss of these important historic road-side objects should be a state-wide preservation concern. At Risk listing will certainly raise awareness of the plight of the original Keystone Markers, but PresPA's standing might also assist the Trust in facilitating working relationships with other state agencies and support might lend "weight" to continuing interactions with PHMC and PennDOT. Further, KMT would like to publicize their new capability to produce new historically accurate Keystone Markers and replacement parts for existing Markers. The Trust hopes to install the first of the new Keystone Markers in high visibility locations and could use PresPA's assistance in attracting

2011 PRESERVATION PA: PENNSYLVANIA "AT RISK" NOMINATION

the attention of major cities such as Philadelphia, Pittsburg and Harrisburg, among others. It is the firm belief of the *Trust* that a successful new Keystone Marker program will increase awareness, as well as interest, in preservation of the existing Markers.

13. ADDITIONAL COMMENTS / RECOMMENDATIONS

The Keystone Marker Trust has the good fortune to have numerous supporters from across the Commonwealth. Many have even provided written letters of support for a recent Department of Community and Economic Development (DCED) grant application still under review by that agency. Those letters of support are attached to this application and include:

PennDOT

Pennsylvania Historical and Museum Commission National Trust for Historic Preservation **Preservation Pennsylvania** Urban Land Institute--Ed McMahon Pittsburgh History and Landmarks Foundation Paul Daniel Marriott and Associates Representative William Adolph (R-165th District and House Appropriations Chairman) Senator Andrew Dinniman (D-19th District) Representative Jim Cox (R-129th District) Representative Tom Murt (R-152nd District) Representative Mark Keller (R-86th District) Franklin County Historical Society Jonestown Borough Lewisburg Borough Wayne Juniata County Highspire Lincoln Highway Heritage Corridor **Guilford Township Supervisor** Borough of Duncannon

LETTERS OF SUPPORT



December 23, 2010

Mr. Rick Guinan Director for the Center for Operations Pennsylvania Department of Community and Economic Development 400 North Street 4th Floor Harrisburg, PA 17120

Re: Keystone Marker Trust

Dear Mr. Guinan:

I am writing to express the Department's support for the goals and initiatives of the Keystone Marker Trust and their effort to secure funding through the Department of Community and Economic Development to advance their objectives. Many of the Trust's programs are closely aligned with our own "Smart Transportation" themes, particularly the emphasis on strong communities that promote towns over sprawl and the preservation of historic community values as reflected in the markers. The Trust has actively sought to partner with the Department in the maintenance and repair of Keystone Markers, helping to stretch scarce maintenance dollars and greatly enhancing the historic context of community gateways throughout the Commonwealth.

The Department strongly endorses the Keystone Marker Trust's grant application and believes that an investment in the Trust's initiatives will benefit many Pennsylvania communities for a long time to come. Please give their request for funding every possible consideration.

R. Wee Will

FOR Brian G. Thompson, P.E., Director Bureau of Project Delivery



Commonwealth of Pennsylvania Pennsylvania Historical and Museum Commission 300 North Street Harrisburg, Pennsylvania 17120-0024 www.phmc.state.pa.us

EXECUTIVE DIRECTOR

To Whom It May Concern:

Please accept this letter in support of the Keystone Marker Trust's (KMT) application for funding. We understand Preservation Pennsylvania is the KMT's partner in this grant request.

The Pennsylvania Historical and Museum Commission (PHMC) is the official state history organization for Pennsylvania and is specifically charged with reviewing all signage that is historical in nature.

We understand that history is one of the state's most valuable assets as it faces considerable challenges in the years ahead to attract and retain industries, enhance tourism by marketing unique places, and rebuilding civic pride.

The program being established by the Keystone Marker Trust is an economical, long-lasting way to address these needs while creating employment opportunities across the state and reducing the state's infrastructure burden for years to come.

The keystone markers were once character-defining features of all of Pennsylvania's towns, river crossings, trails, etc. In the places where they remain, they are cherished elements of local fabric. Sadly, though many towns and civic groups have long sought to restore, refurbish, or replace their markers, the ability to do so has not existed for nearly 50 years. At PennDOT's request, the Keystone Marker Trust has assumed responsibility for the marker program and has worked diligently to create a program that will:

- Use the markers to market Pennsylvania towns and attractions using an interactive website that is tied into Google Earth and mobile Ipod/Droid features.
- Encourage adoption of the state's sustainable growth policy codified in the Keystone Principles & Criteria for Growth, Investment & Resource Conservation.
- Marker-adopting organizations will pledge to adopt the Keystone Principles.
- Promote community stewardship and civic pride through marker adoption. The KMT is developing an educational tool kit to use the markers to teach state and community history.

Production and installation of new markers, as well as repair of existing markers will be undertaken by Pennsylvania workers. Paints provided by Pittsburgh Paints and preservation and restoration services by Pennsylvania firms will generate employment in the near and long term.

The Keystone Marker Trust is seeking only modest support to augment the donations and volunteer labor they have marshaled from across the Commonwealth. We strongly encourage your support of their program.

Barbara Franco Executive Director

NATIONAL TRUST FOR HISTORIC PRESERVATION®

To Whom It May Concern,

Please accept this letter in support of the Keystone Marker Trust's (KMT) application for funding. The National Trust for Historic Preservation has a great interest in Pennsylvania's future and recognizes this opportunity to enhance the state's tourism by marketing its unique places.

The keystone markers were once a character-defining feature for all of Pennsylvania's towns, river crossings, and trails. In the places where they remain, they are cherished elements of local fabric. Though many towns and civic groups have long sought to restore, refurbish, or replace their markers over time, the ability to do so has not existed for nearly 50 years.

At PennDOT's request, the Keystone Marker Trust has assumed responsibility for the marker program and will provide an economical, long-lasting way to address tourism, history, and create civic pride and a sense of place, while at the same time enhancing employment across the state and reducing the Pennsylvania's own infrastructure burden for years to come.

We strongly encourage your support of their program.

Sincerely,

Walter W. Jallas

Walter W. Gallas, AICP Director, Northeast Field Office

Northeast Field Office Office 6401 Germantown Avenue Philadelphia, PA 19144 P 215.848.8033

F 215.848.5997

E nefo@nthp.org

Headquarters' Office 1785 Massachusetts Avenue, NW Washington, DC 20036 p 202.588.6000 f 202.588.6038 e info@nthp.org www.PreservationNation.org 1025 Thomas Jefferson Street; NW Suite 500 West Washington, DC 20007-5201

202-624-7000 202-624-7140 Facsimile www.uli.org



December 14, 2010

Please accept this letter in support of the Keystone Marker Trust's (KMT) application for funding. I understand Preservation Pennsylvania is the KMT's partner in this grant request.

As the co-author of the book, *Better Models for Development in Pennsylvania*, I have a deep interest in Pennsylvania's future. I recognize Pennsylvania's need for new investment in the multiple senses of that word both from within and outside state boarders.

- Pennsylvania needs to attract new industry and retain and grow existing industry by setting itself apart from other investment-hungry states.
- Pennsylvania needs to enhance tourism by marketing its unique places in an equally-unique way accessible to technology-savvy visitors, most of whom arrive by car.
- Pennsylvania needs a rebirth of civic pride and a re-commitment of its citizens to responsibility for the place they call home. As state resources to care for its infrastructure become increasingly stretched, a citizenry cognizant of the cumulative value of even small acts of stewardship becomes increasingly necessary.

I see the program being established by the Keystone Marker Trust as an economical, long-lasting way to address all of these needs while at the same time creating employment across the state and reducing the state's own infrastructure burden for years to come.

A recent DCNR report decried Pennsylvania's gateways as lacking in ways that negatively impact outside investment, tourism, and civic pride. Emblematic of this deficiency is our communities' ongoing loss of their most recognizable and distinctly Pennsylvania feature: the muchphotographed, century-old keystone markers that once guarded all of their entrances.

The keystone markers were once the character-defining features of all of Pennsylvania's towns, river crossings, trails, etc. In the places where they remain, they are cherished elements of local fabric. Sadly, though many towns and civic groups have long sought to restore, refurbish, or replace their markers, the ability to do so has not existed for nearly 50 years. At PennDOT's request, the Keystone Marker Trust has assumed responsibility for the marker program and has worked diligently to create a program that will:

Board of Trestees

Members of the Executive Compiliee

durancy dissants, norman, contrains, angenera Sautal Bone (con-), CU Dae Oberiner Joseph E. Brown: See Francisco, L.K. Vice Obertham, Volum, and Practic Danji J. Carler, Itylie, L.K. James J. Curlis III San Francisco, DA Allohael B. Fascilelly, New York, NY Fabricia R. Healy Bologi NG Vice Guarman, Distance Jus Keith G. Kerr Hours Jorn Scott D. Malkin, Lengen, brood Kingdon Pice Charanni Alexander Ollo, Hernburg, Earmany-Char Charanni Peter S., Brunnell, Jacksteville, Fl Fire Galacolais Lynn Thurney, Chicago, H. Daniel G. Van Egg. Las Volais IV Brei R. Wilkerson Austr. 1). Tigld W. Manshield, Charlotter (6) Marilyn Jordan Taylor, Polocelobia Po James D. Klingpeil, Seo Francisco, EA UD Foundation Charmon Patrick L. Phillips, Washington, UC Unit Executive Othern

Lindet Execution Officies Descriptor J, Alberg San Foragenes CA Omrality L, Alberg San Foragenes CA Omrality L, Alberg San Foragenes CA Omrality L, Alberg San Foragenes CA Pater E, Baccall, Hawy Yoh, WY Daniel B, Ballerd Little Book, All Hyra Biar, Macadrau M John Brucksham, Chicano L. Preadon Butteler, Asadrau M John Brucksham, Chicano L. Preadon Butteler, Asadrau M John Brucksham, Chicano L. Preadon Butteler, Asadrau M John Brucksham, Chicano L. Autor A, Carrallell, online, Urban Bachloni Jamps J, Chaillen, A.: Bolton S. Raymund Dans, Houng Son Stimut KT, Castal, and Hannolizer Altan M, Cannell Symphon, RY Jan A, O Reell, Winsteiner The Mannolizer Bianar J, Danalen H, Liss Angeles LA Jan A, O Reell, Winsteiner The Mannolizer Bianar J, Danalen H, Jan Angeles LA Jan A, O Reell, Winsteiner The Mannolizer Barry H, Frangen H, Jane Angeles LA Harry H, Frangen H, San Angeles LA Harry H, Frangen H, Bannor AD Hencerg D, Henkaman H, San Angeles LA Harry H, Frangen H, San Angeles LA Harry H, Frangen H, San Angeles LA Harry H, Frangen H, Bannor AD Hencerg D, Henkaman H, San Angeles LA Harry H, Frangen H, Bannor AD Hencerg D, Henkaman H, San Angeles LA Harry H, Frangen H, Bannor AD Hencerg D, Henkaman H, San Angeles LA William A, Calcherist Manno LA William A, Calcherist Manno LA Separate J. Jenuary Jew Yool (Y) Learne Gathwart Konow, GT William A. Gildensi Altanta GA Engela J. Catologi, J. Borotano, G. Borentav Grays, J. Storetano, G. Sangh Spurio, Twoalinghi, Wa Tean Dia Kasawarti, Sandon Markov, G. Jan J. Hony, Jr., Haingi, R.O. Tana Garci, Peteratic, Boro, J. Jana Hubar, M. Jain W., Hinghi, C. Dong, H. Kennell, W., Hubar, Chensyn, H. Sanar Hubar-William, Carolisano, Elan, C. Sanari, Kasata, Gar Sengar, W. Banand, Davie, M. Sanari Hubar-William, Chelsano, Elan, C. Sanari J. Anatata, Go Sanari Kasata, Sanari Jan, Kasata, Go Sanari Kasata, Kasata, Go Sengar J. Anatan, Da Jangi, J. Sanari Kasata, Sa Brengry W. Brunnel, Tonicrop JI. Wopine S. Hydra Xuanta, So. Beorga Dattee, The Hugan, The Netterlandy-Handl S. Jensen, Leffer Anal, H. Gregory K. Johnson, Senthe WA, defereo D. Kattelli, Paton HL Badt Kanifaan, Returnsky M. Belank Katti, Watter Yoney M. Dennis Manifaan, Returnsky Chenny Kant Heam, Followson We, Chenny Kant, Heam, Hong Yan, JY Chenny Kant, Heam, Hong Yan, JY Chenny Kant, Heam, Hong Yan, Watter J. Lawy, Leine A. Amerik M. Lawle, Hong Kant Rater JJ, Lews, R., angelangther, QA Yalior Z, Machana, San Amerika, QA Jan Martz New York Di Toy Hildan Marth Samt Marcon Ja Toy Hildan March Samt Marcon Jak Gauga M. Marcin Saho An, UA Fash Marcines, Januari Muran Marriles E. Martin, Editano, it Galarti, Batterine, Ney Andre Lie Samiaga Mercent Lagradis E, Martin Riccard H, Martin S, Karan H, Martin R, Karan H, Markin K, Kang K, Kan Carl Weishmen, Josephane, Ar Kazehika Yanahanila Tokon, Joar-Sanades Yana (Locon, MG F. kert Zavlikovský Dolas TX Ján H., Zsimer, Johanneslavní South Maine

- Use the markers to market Pennsylvania towns and attractions using an interactive website that is tied into Google Earth and mobile Ipod/Droid features. On-the-road travelers will be able to find the markers closest to them at any given moment and click on an icon that will tell them about special events and attractions in that marker's town. Municipalities will be given access to update the information associated with their marker.
- Encourage adoption of the state's sustainable growth policy codified in the Keystone Principles & Criteria for Growth, Investment & Resource Conservation. Markeradopting organizations will pledge to adopt the Keystone Principles. The Principles are the state's own blueprint to attract investment with a high return and minimal drain on state resources and infrastructure. The Principles guide towns to think and act collectively in ways that protect our open space and heritage resources while reinvigorating our under-utilized commercial and industrial assets.
- Promote community stewardship and civic pride through marker adoption. The KMT is developing an educational tool kit to use the markers to teach state and community history.

Production and installation of new markers, as well as repair of existing markers will be undertaken by Pennsylvania workers. Paints provided by Pittsburgh Paints and preservation and restoration services by Pennsylvania firms will generate employment in the near and long term.

The Keystone Marker Trust is seeking only modest support to augment the donations and volunteer labor they have marshaled from across the Commonwealth. I strongly encourage your support of their program.

Mahon

Edward T. McMahon Senior Resident Fellow

PITTSBURGH HISTORY & LANDMARKS FOUNDATION



100 West Station Square Drive, Suite 450 Pittsburgh, PA 15219-1134 412-471-5808 • FAX 412-471-1633 • www.phlf.org

January 10, 2011

Mr. Rick Gynan Director, Center for Operations Department of Community Economic Development 400 North Street – 4th Floor Harrisburg, PA 17120

Dear Mr. Gynan:

Please accept this letter in support of the Keystone Marker Trust's (KMT) application for funding. We understand Preservation Pennsylvania is the KMT's partner in this grant request.

Our organization has as its mission to identify and save historically significant places; revitalize historic neighborhoods, towns and urban areas; preserve historic farms and historic designated landscapes; and educate people about the Pittsburgh region's rich architectural heritage.

With this mission, we have a deep interest in Pennsylvania's future. Pennsylvania needs to enhance tourism by marketing its unique places in an equally-unique way accessible to technology-savvy visitors, most of whom arrive by car. We see the program being established by the Keystone Marker Trust as an economical, long-lasting way to address this need while at the same time creating employment across the state.

A recent DCNR report written by renowned Urban Land Institute Senior Fellow Ed McMahon decried Pennsylvania's gateways as lacking in ways that negatively impact outside investment, tourism, and civic pride. Emblematic of this deficiency is our communities' ongoing loss of their most recognizable and distinctly Pennsylvania feature: the much-photographed, century-old keystone markers that once guarded all of their entrances.

The keystone markers were once the character-defining features of all of Pennsylvania's towns, river crossings, trails, etc. In the places where they remain, they are cherished elements of local fabric. Sadly, though many towns and civic groups have long sought to restore, refurbish, or replace their markers, the ability to do so has not existed for nearly 50 years.

At PennDOT's request, the Keystone Marker Trust has assumed responsibility for the marker program and has worked diligently to create a program that will:

• Use the markers to market Pennsylvania towns and attractions using an interactive website that is tied into Google Earth and mobile Ipod/Droid features. On-the-road

travelers will be able to find the markers closest to them at any given moment and click on an icon that will tell them about special events and attractions in that marker's town. Municipalities will be given access to update the information associated with their marker; and

• Promote community stewardship and civic pride through marker adoption. The KMT is developing an educational tool kit to use the markers to teach state and community history, among other things.

Production and installation of new markers, as well as repair of existing markers will be undertaken by Pennsylvania workers. Paints provided by Pittsburgh Paints and preservation and restoration services by Pennsylvania firms will generate employment in the near and long term.

The Keystone Marker Trust is seeking only modest support to augment the donations and volunteer labor they have marshaled from across the Commonwealth. We encourage your support of their program.

τ Arthur P. Ziegler, Jr. President

Paul Daniel Marriott + Associates

Historic and Scenic Road Preservation Planners

3140 Wisconsin Avenue, NW, Suite 804 Washington, DC 20016 USA 202.686.2860

20 January 2011

To Whom it May Concern:

Please accept this letter in support of the Keystone Marker Trust's (KMT) application for funding. I understand Preservation Pennsylvania is the KMT's partner in this grant request.

Paul Daniel Marriott + Associates (PDM+A) is a nationally and internationally recognized leader in the field of historic roads. The firm has been an advocate for responsible and sustainable planning for historic road resources working for local, state, tribal and national governments. Dan Marriott, Principal, earned his BS in Landscape Architecture from the Pennsylvania State University and is both familiar with and aware of the important contribution the Keystone Markers provide to roadside Pennsylvania, community gateways and natural resource identification across the state. Collectively, the markers form an important collection that unifies and distinguishes the state.

PDM+A supports the goals outlined by the Keystone Marker Trust:

- Pennsylvania needs to attract new industry and retain and grow existing industry by setting itself apart from other investment-hungry states.
- Pennsylvania needs to enhance tourism by marketing its unique places in an equally-unique way accessible to technology-savvy visitors, most of whom arrive by car.
- Pennsylvania needs a rebirth of civic pride and a re-commitment of its citizens to responsibility for the place they call home. As state resources to care for its infrastructure become increasingly stretched, a citizenry cognizant of the cumulative value of even small acts of stewardship becomes increasingly necessary.

A recent DCNR report by the Urban Land Institute decried Pennsylvania's gateways as lacking in ways that negatively impact outside investment, tourism, and civic pride. PDM+A has long used Pennsylvania gateways as an example of state and local transportation and tourism policy that diminishes the historic richness and desirable destinations in the Keystone State through negative first impressions. Preserving, protecting and restoring the historic Keystone Markers would be an important effort in correcting Pennsylvania's gateway inequality with neighboring states.

The keystone markers were once the character-defining features of all of Pennsylvania's towns, river crossings, trails, etc. In the places where they remain, they are cherished

PAGE TWO

elements of local fabric. Sadly, though many towns and civic groups have long sought to restore, refurbish, or replace their markers, the ability to do so has not existed for nearly 50 years. At PennDOT's request, the Keystone Marker Trust has assumed responsibility for the marker program and has worked diligently to create a program that will:

- Use the markers to market Pennsylvania towns and attractions using an interactive website that is tied into Google Earth and mobile Ipod/Droid features. On-the-road travelers will be able to find the markers closest to them at any given moment and click on an icon that will tell them about special events and attractions in that marker's town. Municipalities will be given access to update the information associated with their marker.
- Encourage adoption of the state's sustainable growth policy codified in the <u>Keystone Principles & Criteria for Growth, Investment & Resource Conservation</u>. Marker-adopting organizations will pledge to adopt the Keystone Principles. The Principles are the state's own blueprint to attract investment with a high return and minimal drain on state resources and infrastructure. The Principles guide towns to think and act collectively in ways that protect our open space and heritage resources while re-invigorating our under-utilized commercial and industrial assets.
- Promote community stewardship and civic pride through marker adoption. The KMT is developing an educational tool kit to use the markers to teach state and community history.

Production and installation of new markers, as well as repair of existing markers, will be undertaken by Pennsylvania workers. Paints provided by Pittsburgh Paints and preservation and restoration services by Pennsylvania firms will generate employment in the near and long term.

The Keystone Marker Trust is seeking only modest support to augment the donations and volunteer labor they have marshaled from across the Commonwealth. PDM+A strongly encourages your support of their program.

hit

Paul Daniel Marriott Principal

ANDREW E. DINNIMAN

State Senator 19TH District

Senate Box 203019 183 Main Capitol Building Harrisburg, PA 17120-3019 717-787-5709 Fax: 717-787-4384

One North Church Street West Chester, PA 19380-3006 610-692-2112 Fax: 610-436-1721 Email: andy@pasenate.com

Website: www.senatordinniman.com

West Chester



Senate of Pennsylvania

February 11, 2011

Mr. Rick Guinan, Director Center of Operations PA Department of Community and Economic Development 400 North Street Harrisburg, PA 17120

Dear Mr. Guinan,

I am writing to support Keystone Marker Trust and their application to be awarded funding through the Department of Community and Economic Development.

The Keystone Marker Trust's mission is to establish a program around markers that celebrates Pennsylvania's identity and creates a network of Pennsylvania communities and organizations dedicated to sound sustainable growth that encourages tourism and responsible citizenship. It is my understanding that the Keystone Marker Trust will use department funding for a two phase project dedicated to producing and re-installing replica markers. Phase one involves the creation of new patters that will allow for the Keystone Marker Trust to restore the most damaged markers and install new ones. Phase two will provide funds to towns to re-install long-missing markers and encourage them to adopt the Keystone Marker Trust principles.

I support Keystone Marker Trusts application and I believe that the Pennsylvania Department of Community and Economic Development will find that Keystone Marker Trusts efforts meet the letter and spirit of the program an respectfully urge the Department to award the full amount of their request.

Sincerely,

Committees:

Education, Minority Chair

Agriculture and Rural Affairs

Communications and Technology Consumer Protection / Professional Licensure

Environmental Resources and Energy

Local Government

Policy, Deputy Chair

State Government

Veterans Affairs and Emergency Preparedness

Ben Franklin Technology Development Authority

Education Commission of the States

Joint Legislative Conservation Committee

Life Sciences and Biotechnology Caucus, Co-Chair Pennsylvania Charitable Nonprofit Caucus, Co-Chair Pennsylvania Emergency Management Council

State Board of Education

Andrew E. **Dinniman** State Senator – 19th District

AED:dcv

JIM COX, MEMBER 129[™] LEGISLATIVE DISTRICT

HARRISBURG OFFICE: 155A EAST WING P.O. BOX 202129 HARRISBURG, PA 17120-2129 PHONE: (717) 772-2435 FAX: (717) 260-6516

DISTRICT OFFICE: 2909 WINDMILL ROAD, SUITE 7 SINKING SPRING, PA 19608-1681 PHONE: (610) 670-0139 FAX: (610) 927-3584 TOLL FREE: (866) 538-2938

E-MAIL: JIMCOX@REPJIMCOX.COM

WEBSITE: WWW.REPJIMCOX.COM



HOUSE OF REPRESENTATIVES

COMMONWEALTH OF PENNSYLVANIA

HARRISBURG

COMMITTEES EDUCATION FINANCE LABOR RELATIONS REPUBLICAN POLICY STATE GOVERNMENT

APPOINTMENTS PROPERTY TAX REFORM TASK FORCE, CHAIR

CAUCUSES & COALITIONS ANTI-GAMBLING COALITION FIRE AND EMERGENCY SERVICES PRO-LIFE CAUCUS SCHOOL PROPERTY TAX RELIEF CAUCUS VETERAN'S CAUCUS

February 16, 2011

Rick Guinan, Director, Center of Operations Department of Community & Economic Development 4th Floor, Keystone Bldg Harrisburg, PA 17120

Dear Mr. Guinan:

A Single Application for Assistance completed by the Keystone Marker Trust and Preservation Pennsylvania has been submitted to your department for consideration. I understand Preservation Pennsylvania is the KMT's partner in this grant request.

Keystone markers once marked the entrance to almost every Pennsylvania town and are a true piece of state history. The funding requested would allow the restoration and replacement of the once-common keystone highway markers. In addition to restoring and replacing the markers, KMT has also accepted the responsibility of maintaining the markers thus removing that burden from the Department of Transportation.

I can assure you that the Keystone Marker Trust is a worthy competitor in the grant program and that this particular venture will provide a benefit for the entire state of Pennsylvania. Additionally, all who travel our roadways will benefit from their dedication and hard work.

The application has my full support. I urge you and the Department to strongly consider and approve this application should the request meet all of the eligibility requirements for the grant program. Should you need any additional information, or if I can be of assistance in any way, please feel free to contact me.

Sincerely,

Jim Cox State Representative 129th District

JAC/jes

cc: Nathanial Guest

January 31, 2011

Rick Guinan, Director Center of Operations PA Dept. of Community and Economic Development 400 North Street Harrisburg, PA 17120

Dear Mr. Guinan:

I am pleased to learn that the Keystone Marker Trust has completed a grant request to DCED to restore cast iron town name signs. I wish to express my full support for this project.

I realize that the Keystone Markers which once graced the entrance to Pennsylvania towns, rivers, creeks, etc., were an important characteristic of our state's identity using the brilliant blue and gold keystone on each marker. In order to continue this recognition of Pennsylvania's identity it is important that these markers be restored and re-introduced as proud symbols unique to our state. I agree with the Trust that restoration of these markers creates a network of Pennsylvania communities dedicated to sound, sustainable growth that encourages tourism and responsible citizenship.

So that this project can move forward and provide an important impression for visitors and reminders for citizens of our Pennsylvania communities of their own place in society for future generations any monies you can provide through a grant will be gratefully appreciated. Therefore, I urge favorable review of the grant request for funding to restore the many cast iron name town name signs throughout the commonwealth. Thank you for allowing me the opportunity to express my support for a project that will be valuable to so many of our citizens of all age groups.

Sincerely,

MARK K. KELLER State Representative 86th Legislative District WILLIAM F. ADOLPH, JR., MEMBER ROOM 245, MAIN CAPITOL BUILDING PO BOX 202165 HARRISBURG PA 17120-2165 PHONE: (717) 787-1248 FAX: (717) 705-1851

> DISTRICT OFFICE: 920 WEST SPROUL ROAD SPRINGFIELD PA 19064 PHONE: (610) 544-9878 FAX: (610) 338-2294



HOUSE OF REPRESENTATIVES COMMONWEALTH OF PENNSYLVANIA HARRISBURG

March 2, 2011

COMMITTEES: APPROPRIATIONS COMMITTEE REPUBLICAN CHAIRMAN

PENNSYLVANIA HIGHER EDUCATION ASSISTANCE AGENCY CHAIRMAN

RULES COMMITTEE

WEBSITE: williamadolph.com E-MAIL: wadolph@pahousegop.com

The Honorable C. Alan Walker Secretary Department of Community and Economic Development 4th Floor, Commonwealth Keystone Building Harrisburg, PA 17120

Dear Secretary Walker:

A Single Application for Assistance completed by the Keystone Marker Trust and Preservation Pennsylvania is being submitted to your department for consideration via on-line through the Department's website. Their application number is 8015912. I support their efforts in this valuable project.

The purpose of this grant request is to promote community development and tourism in Pennsylvania through restoration and replacement of the beautiful keystone highway markers. This project would provide a favorable first impression for visitors and reminders for citizens of our Pennsylvania communities of their own place in society for future generations to come. As you can see by the project description, the funding requested is important to the Keystone Marker Trust and Preservation Pennsylvania to allow them to continue the project successfully.

The Keystone Marker Trust and Preservation Pennsylvania is a worthy competitor in the grant program and plays a vital role in the community.

This application has my support. I urge you and your Department to strongly consider and approve this application should the request meet all of the eligibility requirements for the grant program.

William F. Hda

William F. Adolph, Jr., Member 165th Legislative District



P.O. BOX 582 • LIGONIER, PA 15658 • PHONE: 724.238.9030 • FAX: 724.238.9310

August 27, 2010

John T. Graham 365 Peach Ridge Road Elliottsburg, PA 17024

Dear John,

Sorry I could not respond soon after I received your May letter. A few weeks after that I began responding, but remembered you and your wife were waiting to be assigned at a lighthouse for the summer. With the summer winding down, I thought I'd give it another try.

I do remember the May presentation that you and Nathaniel made at the Preservation PA Conference. Our paths also crossed in the lobby of the Commonwealth building when I was manning a table with Alan Chace, formerly of DCNR.

I think your project is amazing; you are to be commended for tackling this enormous project. Road signage is a tough one; they are constantly at risk – vandalism, snowplows, road widenings, neglect, etc. I know we 'lose' about 4-5 of our Lincoln Highway road signs in our 200-mile Corridor each year. It is a strain on our resources and manpower to replace them.

Again, I wish you luck, John.

Olga A. Herbert Executive Director

COUNTY COMMISSIONERS JUNIATA COUNTY

Commissioners JEFFERY M. ZIMMERMAN DALE S. SHELLEY TERESA J. O'NEAL



G. SHERLYN MOSEBEY Solicitor

Administrator/Chief Clerk

ANDREW WINDER

26 NORTH MAIN STREET • P.O. BOX 68 MIFFLINTOWN, PENNSYLVANIA 17059 PHONE 717-436-7704 • FAX NO. 717-436-7766

September 8, 2010

John T. Graham Keystone Marker Trust Fund 365 Peach Ridge Road Elliotsburg, PA 17024

Dear Jack,

Some months ago you contacted me re Mifflintown's town marker located along old route 322 as you enter the borough traveling eastbound. It had been neglected for years and was in sad but restorable condition.

Through your efforts and the cooperation of the Mifflintown Borough Council and the borough maintenance staff the sign has been restored and welcomes travelers to my hometown. There is an adage that says you have only one chance to make a good first impression. The restored Mifflintown Marker and the recent renovation/restoration of the Juniata County Courthouse do just that, make a good first impression!

It is important to preserve the remaining town markers, not only in Juniata County but throughout the Commonwealth. Hopefully other communities will recognize the opportunity they have to "make a good first impression" and have their town marker restored to its original condition.

Thanks for your continued efforts in this endeavor.

Sincerely,

Jeffrey M. Zimmerman Chairman Juniata County Commissioners

EQUAL OPPORTUNITY EMPLOYER



BOROUGH OF JONESTOWN

295 South Mill Street, PO Box 446 Jonestown, PA 17038 Phone: (717)861-5414 Fax: (717) 865-0154 www.jonestownpa.org

May 4, 2010

Mr. Jack Graham 365 Peach Ridge Road Elliottsburg, PA 17024

Dear Mr. Graham:

The Borough of Jonestown was founded in 1761. All of us take great pride in our Historical Community. Many structures of historical significance can be found throughout the town. There are four roads that access the Borough and at each entrance we have placed 'Welcome to Jonestown' signs to assure that everyone entering town feels at home. The welcome signs have been placed in concert with our historical markers in the hope that all who come to visit or pass through will realize the historical significance of our town. We continue to maintain the markers to assure that the importance of the history of Jonestown is not forgotten.

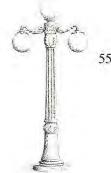
Sincerely,

Tyler Longenecker, Mayor

Jan 13-14

George Kaufman, Former Mayor

Tyler Longenecker, Mayor Dennis Houser, President Oriana Spittle, Vice President Paul Bird, Council Member Lynn Kleinfelter, Council Member Ronald Gue, Council Member Jason Kern, Council Member Joel Lehman, Council Member



Borough of Lewisburg

55 S. Fifth Street, Suite 1 • Lewisburg, Pennsylvania 17837-1867 Telephone 570-523-3614 • Fax 570-524-2270

May 12, 2010

John T. Graham 365 Peach Ridge Road Elliottsburg, PA 17024

Reference: Repainting of Historic Lewisburg Sign

Dear Mr. Graham:

Thank you for bringing the condition of our historic cast iron sign to our attention. Although we are the smallest municipality in Union County, it is still very difficult to be "everywhere" so your expression of concern was certainly welcomed.

The Borough crew immediately took the sign down, hand painted it, and put it back up. I am sure the next time you visit us, you will be pleased with this sign.

Thank you again.

Sincerely,

Borough Manager



175 East King Street Chambersburg, PA 17201 717-264-1667 Email: history@pa.net

Board of Directors:

- Joan Applegate
- Walter Bailey
- Kris Greenawalt
- Ellen Gsell Secretary
- · Heather Hershey Treasurer
- Joyce Horst
- Harold Leister
- · William Nitterhouse
- · Carl Ocker
- Michael Ripton President
- Anna Rotz
- · Beate Schiwek
- · Penny Stoner
- Connie Strunk
- Robert Windemuth Vice President

March 3, 2010

Jack Graham 365 Peach Ridge Road Elliottsburg, PA 17024

Dear Mr. Graham,

Franklin County Historical Society-Kittochtinny and St. Thomas Historical Society support the initiative to locate, restore and replace the cast iron city markers installed by the Pennsylvania Highway Department in the 1920's. Franklin County is fortunate to still display a large number of these markers throughout the county, but at the same time many are missing and unaccounted for. These cast iron city markers loan great credibility to the local landscape of Pennsylvania.

Sincerely,

Kris Greenawalt Board of Directors



THE HIGHSPIRE HISTORICAL SOCIETY

HIGHSPIRE, PENNSYLVANIA 17034

COLLECTION

RESEARCH

PRESERVATION OF LOCAL HISTORY

Debbie Whittle 1681 Landvater Rd. Hummelstown, Pa. August 23, 2010 sdwhit@comcast.net

Nathaniel,

The Highspire Historical Society is currently trying to Possibly get 2 blue and gold Keystone Markers for our town.

Mr. Tom Herald, a former president and long time resident is currently handling the task of researching the Keystone Markers. He would write the correct historical information for the marker/s. His goal is to have the marker/s for our 2014 Bicentennial Celebration. Please accept this letter as a form of support in your project on creating patterns for replica signs.

To contact or for questions:

Mr Tom Herald 169 Market St. Highspire, Pa. 17034 717-939-0887 Regards, Dubbe Whittle, President of the Highspire Historical Society

GUILFORD TOWNSHIP SUPERVISORS

115 Spring Valley Road Chambersburg, Pennsylvania 17202 Phone (717) 264-6626 (Supervisors) (717) 264-0077 (Zoning) e-mail: gtsups@guilfordtwp.us (Supervisors) wstatler@guilfordtwp.us (Zoning)

February 8, 2011

Mr. Nathaniel Guest The Keystone Marker Trust 4020 Prospect Hill Lane Pottstown, PA 19464

To Whom It May Concern:

The Guilford Township Supervisors, Chambersburg, Pennsylvania, located in Franklin County, hope that The Keystone Marker Trust will secure grant money from the Department of Community and Economic Development (DCED) and/or from the Pennsylvania Department of Transportation (PennDOT) Transportation Enhancement Program.

Said grant to be used for creating "patterns" for casting replicas of the town markers and posts that were initially installed by the Pennsylvania Department of Highway in the 1920's and 1930's.

These signs are very historic. Currently, PennDOT does not acknowledge ownership or maintenance responsibility on these signs.

This endeavor by The Keystone Marker Trust is admirable and will fill a void in towns and local governments trying to replace signs that are now missing.

Sincerely, GUILFORD TOWNSHIP SUPERVISORS

Gregory L. Cook Chairman